

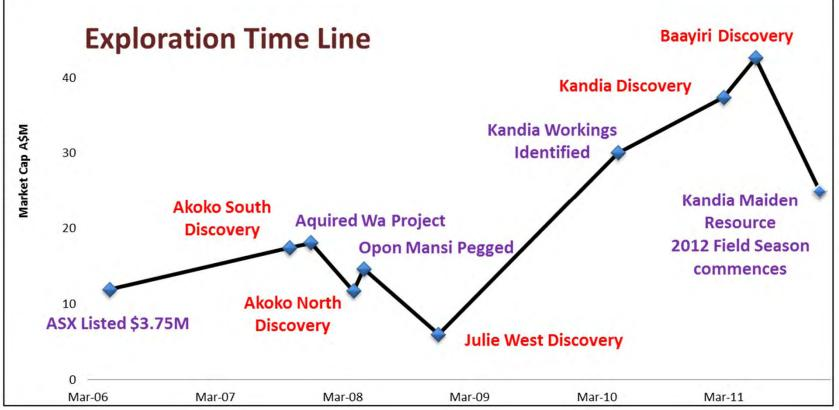


www.castleminerals.com

ASX: CDT



- ASX listed Ghana Focussed Gold Explorer since 2006 ASX: CDT
- Five greenfield gold discoveries made in Ghana





Experienced Board and Management

3



Michael Ashforth - Non Executive Chairman, Executive director of Macquarie Capital. Former MD of Gresham Advisory Partners and partner of Freehills.



Michael Ivey – Managing Director & CEO Geologist, 25 years corporate, technical, exploration and mine development experience Former CEO of 300Koz pa Australian gold producer. 2002 Gold Mining Journal Mining Executive of the Year



Campbell Ansell - Non Executive Director

Chartered Accountant with long term involvement in resources sector having held numerous public, private & government board positions.

Des Kelly- Secretary

Des Kelly has over 30 years financial and corporate management experience focused mainly in the resources sector and provides corporate and administration management expertise to a number of publicly listed companies

Haydn Hadlow- Exploration Manager

Haydn Hadlow is a geologist with more than 25 years Australian and international gold exploration and resource management experience having previously held senior roles with IAMGOLD Corporation, Placer Dome Asia Pacific and Pancontinental Limited

Ed Mills - Supervising Geologist Ghana

Geologist, with MSc from Rhodes University . Extensive exploration and mining experience in Ghana, DRC , Rwanda and Australia

Paul Amoako-Atta - Ghana Representative and Geological Consultant

Geologist, formerly Ghana Geological Survey and Ghana Minerals Commission. Principal of Terrex Limited a Ghana Based geological consultancy



<u>Top 20</u>

Market Statistics

Issued Shares	113.7 m	
Options (40c)	1.05m	NWWW WWWWW 40
Market Cap	\$22 m	بر 10
Cash	\$5.6m	-1M -1M -500K
		1909 Jan10 Jun10 Nov10 Apr11 Sep11 Feb12

	% Issued Capital
Azumah Resources	15.3%
Lujeta Pty Ltd	8.9%
Harper	7.5%
Bridgelane Pty Ltd	6.7%
HSBC Custody Nominees	6.6%
M Ivey Pty Ltd	4.6%
Mr Henry Wiechecki	4.5%
Resources Capital Fund VIp	3.8%
Bluestar Resources Limited	3.3%
Ivoryrose Holdings Pty Ltd	2.6%

75.5%

Tight Capital Structure
Register includes;
Seamans Capital (Boston)
Resource Capital Funds VLP (Denver)

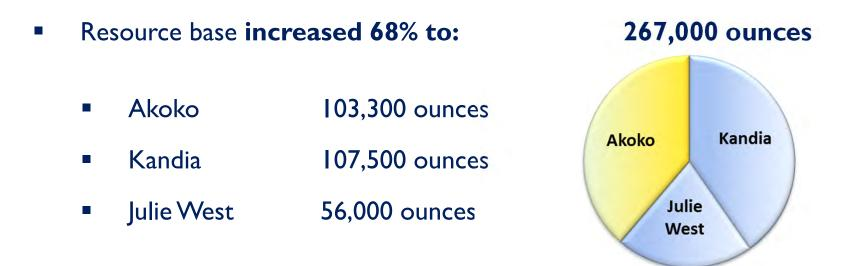
Highly leveraged to exploration success

Directors/Founders

~20%



>11,000km² in 6 project areas



- +60,000m drilling for 2012 is underway following three new gold discoveries from 2011 exploration
- Well funded with \$5.6M



Project Locations and Exploration Activity

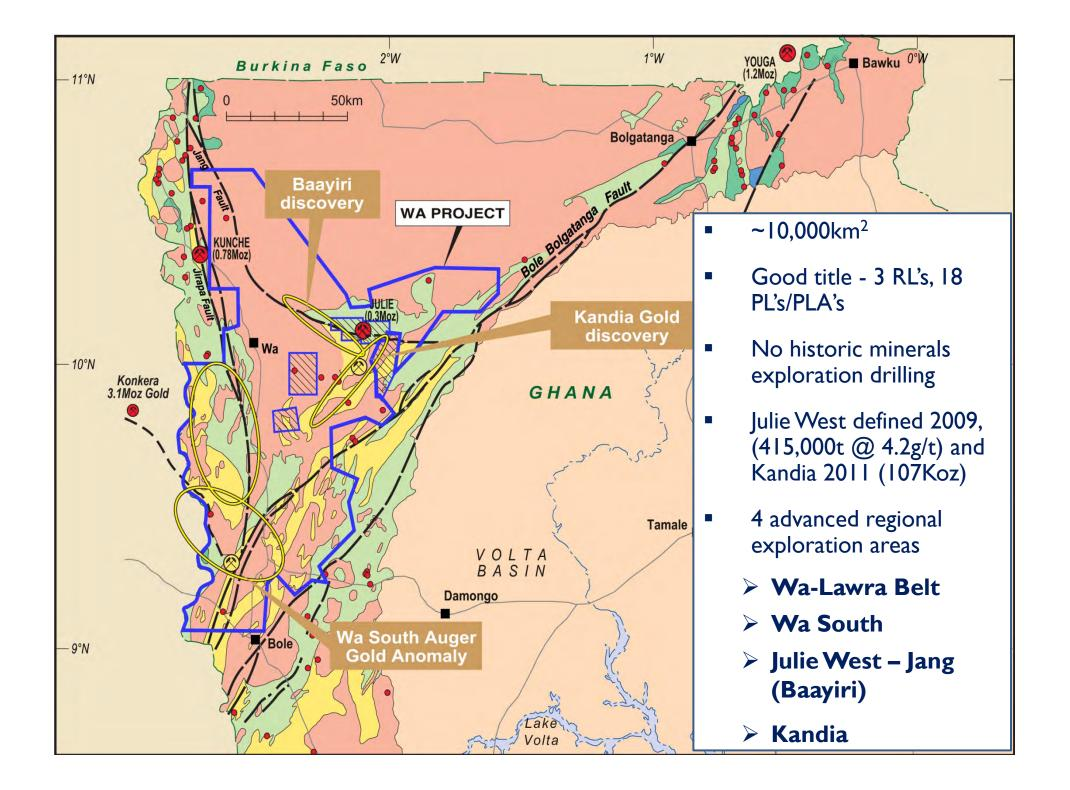
- Four drill rigs and two soil geochemical teams operating at the Wa gold Project in Ghana
- 60,000m of drilling planned for 2012
- Castle's own drill rig successfully commissioned and drilling at Baayiri prospect





- Owner operator rig delivered Jan 2012
- Huge flexibility and cost advantages
- Averaging +4,000m/month @ <\$10/m versus \$30-40m contract rates
- Exploration spend is aggressive but measured and results dependent – low overhead

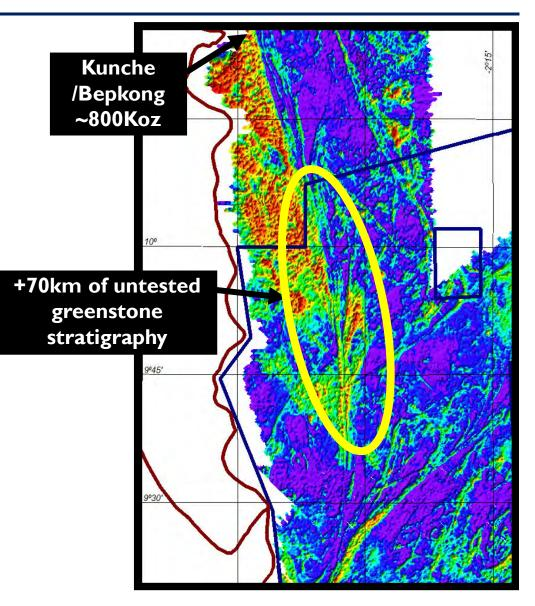






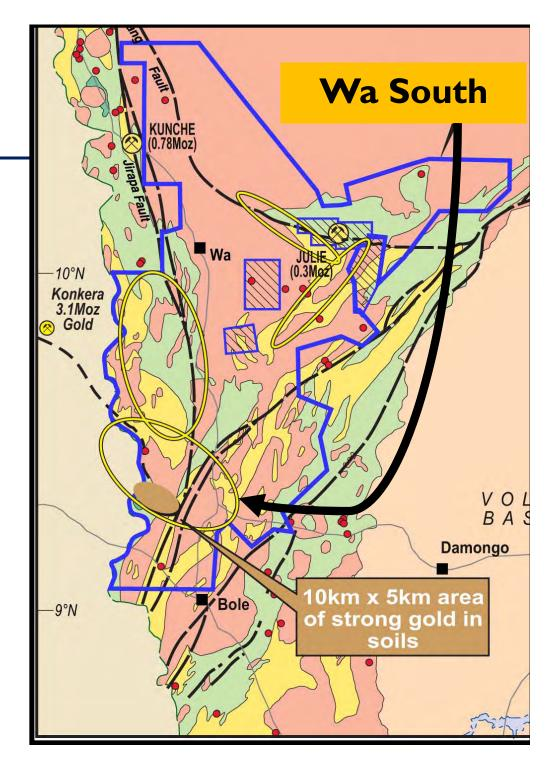
Wa Project – Wa-Lawra Trend

- Wa-Lawra trend (~70 strike km) has same stratigraphy as ~800,000 oz Kunche Bepkong deposits
- Never drilled
- Western area adjacent to Black Volta has variable alluvial cover sequences
- Conventional soils sampling largely ineffective
- Auger and RAB/Aircore drilling required as first test
- 25,000m initial RAB/Auger program underway



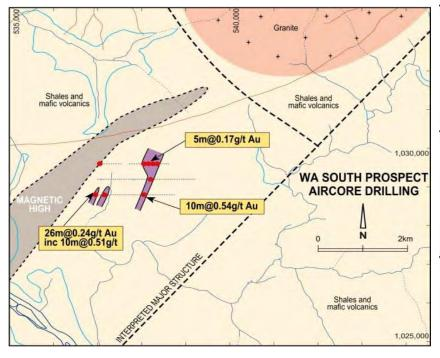


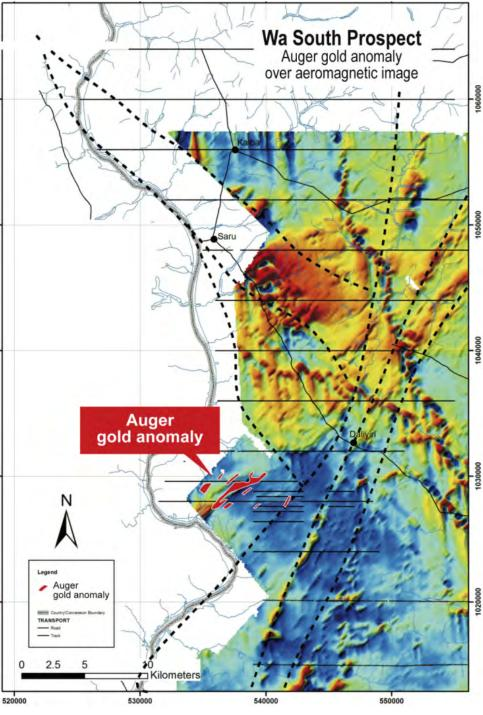
- Intersection of Wa-Lawra and Bolgatanga greenstone belts
- Extension of Batie West structure
- No pre Castle drilling
- Soil anomaly confirmed and refined by auger drilling
- I 12 aircore holes on 3 lines completed as first test of the 5km x 3km auger anomaly
- Birimian sediments intersected in all holes

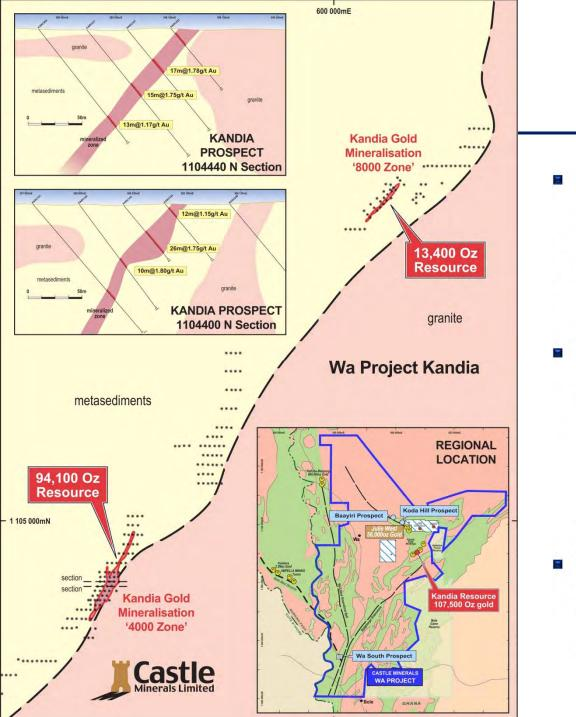




- Maiden aircore drilling outlines coherent gold trend intersecting
- 26m @ 0.24 g/t gold from 25m to EOH
 inc.10m @ 0.51g/t gold from 25m and
- 10m @ 0.54 g/t gold from 25m
- First RC drill test Feb 2012







Kandia Prospect

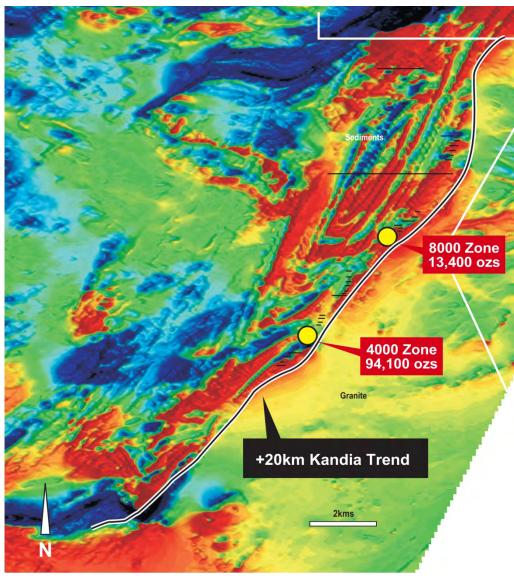
- Gold mineralisation discovered in 2010 with the first resource drilling being undertaken in 2011
- Extensive soil sampling, airborne geophysical surveys and 264 RC drill holes completed for 19,541m
- Maiden Mineral Resource of 3.3mt @ 1.0g/t gold for 107,500 Ozs

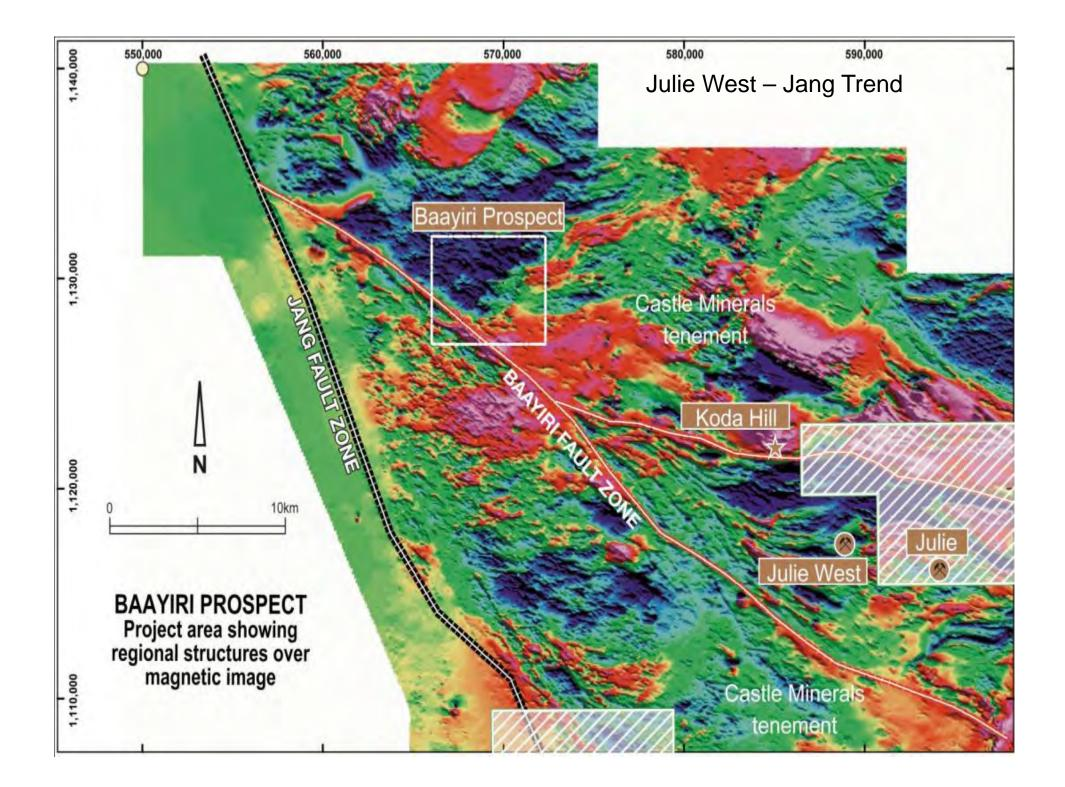


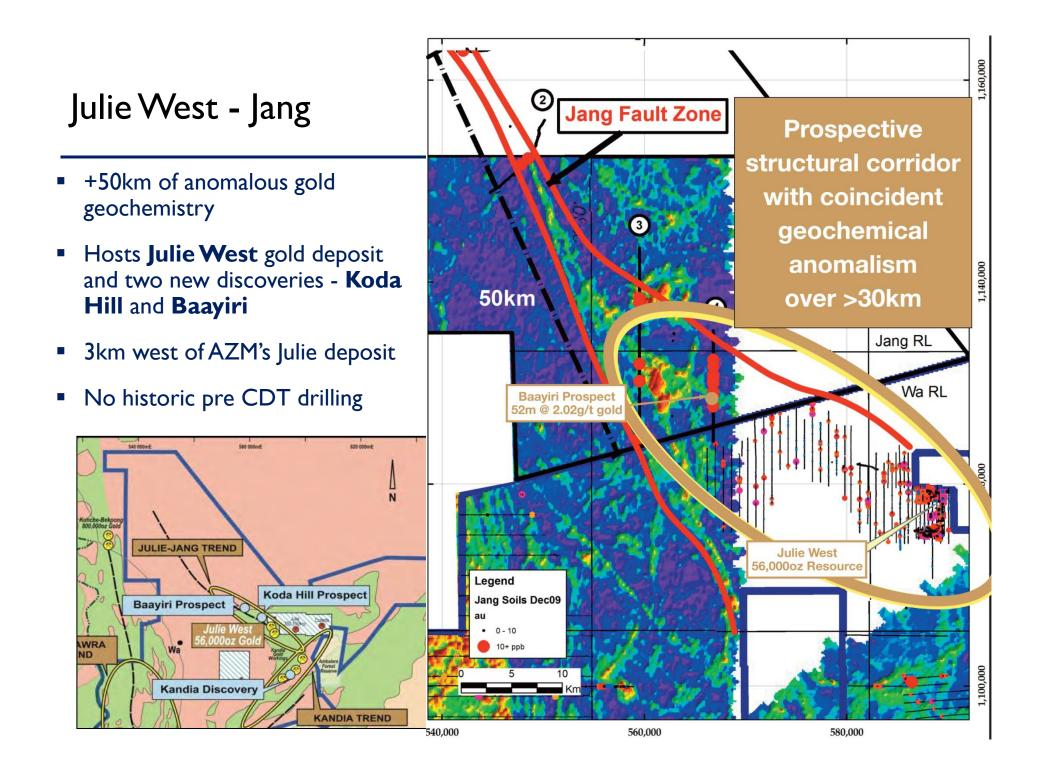
Kandia Prospect

- A +20km granite/sediment contact zone hosting sediment hosted gold mineralisation.
- RC and RAB programs proposed for 2012 to extend known mineralisation and test parallel and strike extent targets






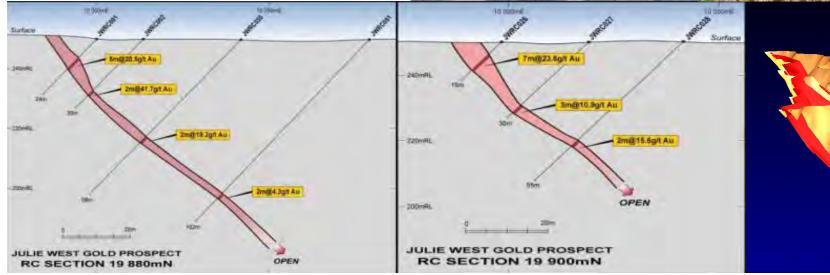




Julie West – Jang

- 500m long laminated quartz vein
 5m @ 28g/t gold, 2m @ 41g/t gold
 7m @ 23g/t, 3m @10g/t
- Conceptual open pit study (\$600/oz shell) captures
 250kt@ 4.9g/t gold
- Cash cost of US\$295/oz

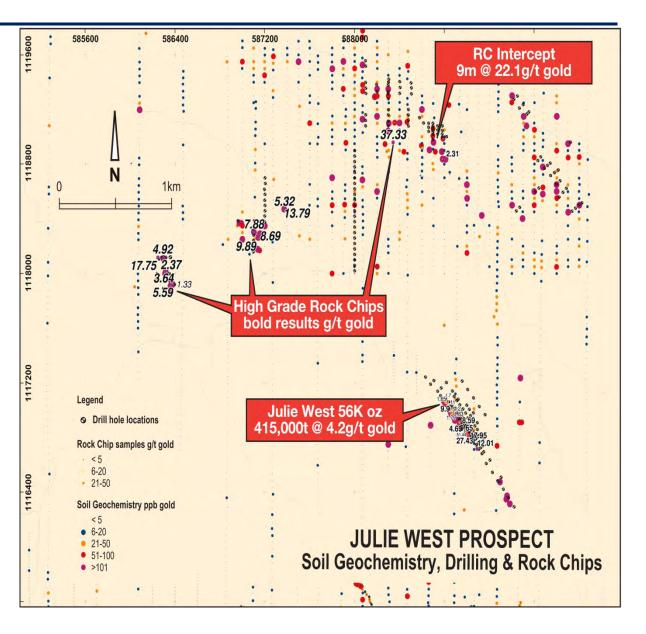


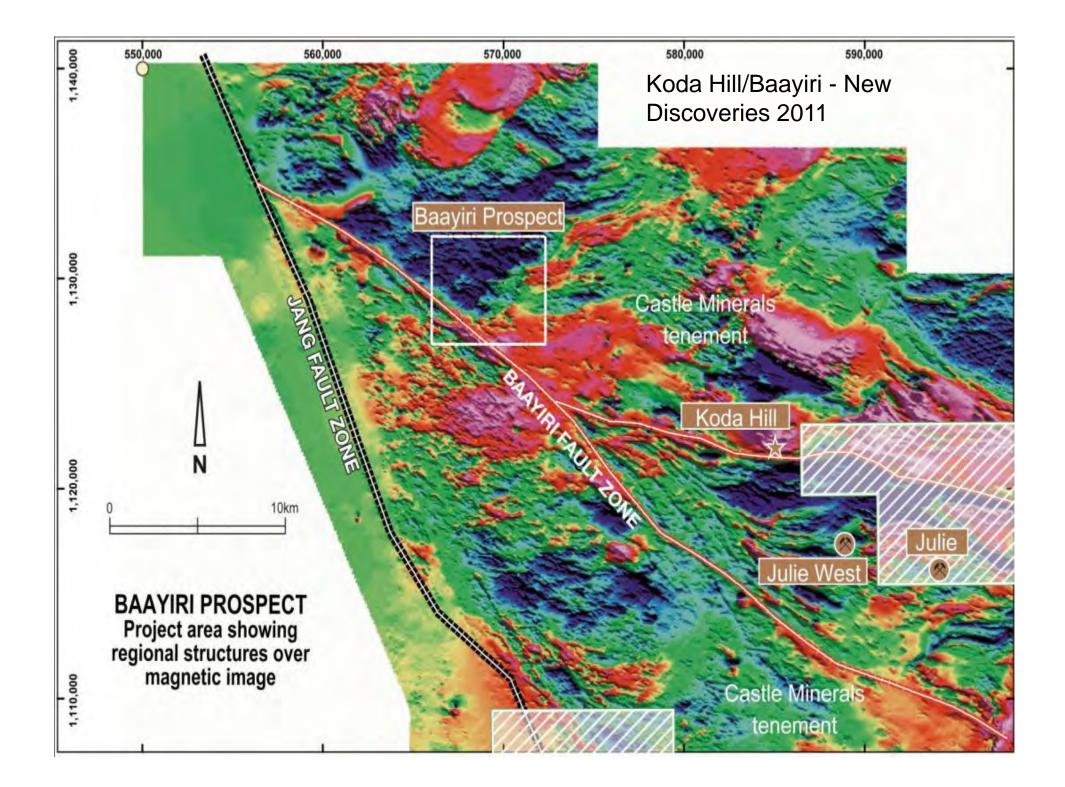




Julie West – Jang

- High grade rock chips and RC intercepts 4km north of Julie West deposit offer immediate drill targets
- This area will be a priority for RC drilling along with areas of untested laminated vein subcrop reporting rock chips up to 37g/t gold





Baayiri

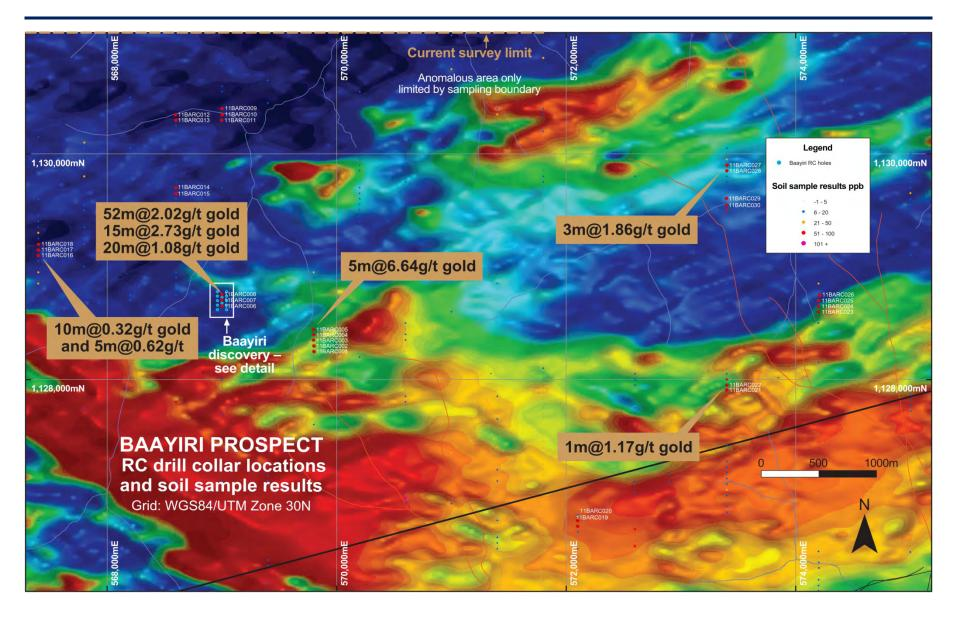


- A large previously unexplored area of anomalous soil geochemistry (12 x 6km) only limited by the boundaries of soil sampling
- First RC drilling in 2011 intersected
 - 52m @ 2.02g/t from 15m
 - **5m @ 6.64g/t** from surface
 - 20m @ 0.55g/t gold from I 0m
 - I 5m @ 2.73 g/t gold from 30m
 - inc. I 0m @ 4.0g/t gold from 30m
 - **20m @ I.08 g/t** gold from 20m
 - 3m @ 1.86g/t gold from 0m (eastern zone)
- RAB, RC, Auger rigs onsite and soils programs underway





Baayiri





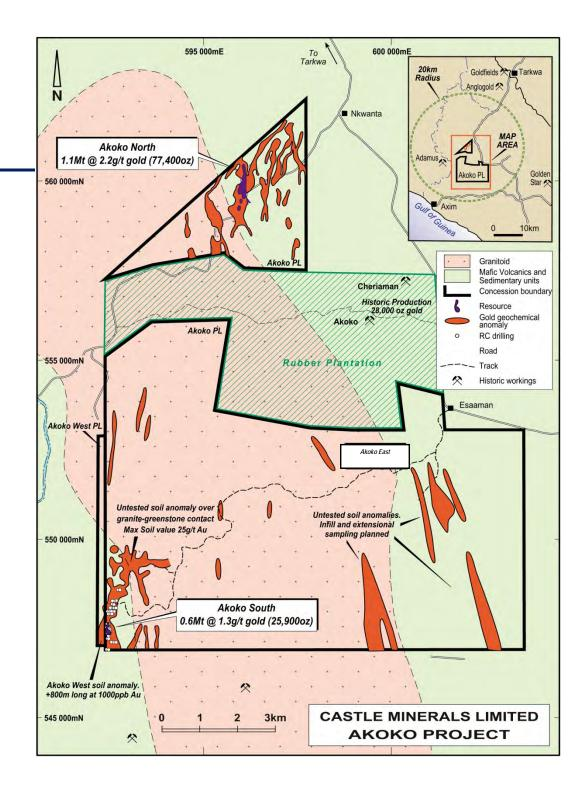
Akoko Project

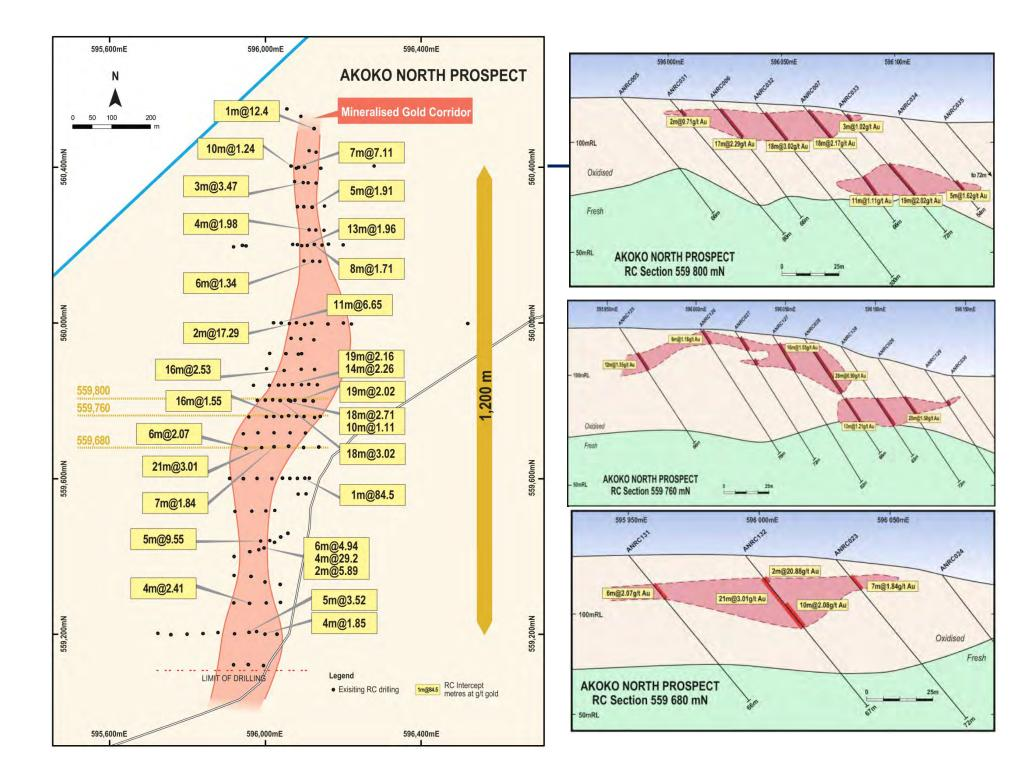
- Ashanti Gold Belt
- I0km east of 2 Moz Salman Gold Project and 30km south of 22 Moz Tarkwa gold deposits
- Resource grade at Akoko North increased by 37%
- Akoko North hosts I.Imt @ 2.2g/t gold for 77,400 ozs
- Combined Resource estimate totals 103,300 ozs
- Scoping studies at Akoko North captures 1.07mt @ 2.0g/t gold (68,000 ozs) at a cash cost of US\$575/ounce





- Significant soil anomalism, extends for an aggregate
 15 strike km and offers
 immediate new drill
 targets
- Recent exploration success along strike of Akoko East anomalies by competitors









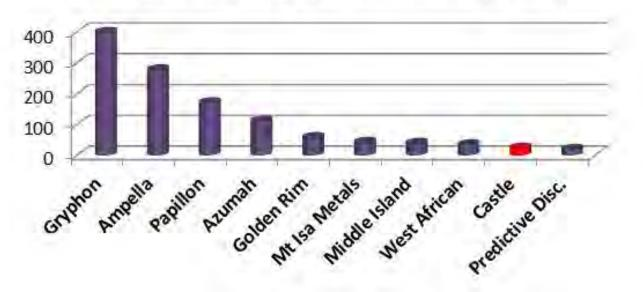
- ~10,000km² Wa Project is an exceptional underexplored landholding
- >50,000m of drilling completed in 2011
- Kandia, Baayiri and Koda Hill greenfield gold discoveries
- Initial Resource for Kandia
- Purchased own drill rig + 3 new support vehicles
- CR BOOL

- Established Exploration Office in Wa
- Field work well underway on Wa project +60,000m drilling planned for 2012
- Established that the Wa landholding is widely mineralised and hosts a variety of gold mineralisation styles in different rocks types



Strong news flow expected upon receipt of assay results

One of the cheapest West African stocks with potential for multiple uplift on exploration success



Gross Market Capitalisation (A\$M)

web: www.castleminerals.com							
email: mivey@castleminerals.com	Perth Office: Unit 6, I Clive Street West Perth						
phone: +618 9322 7018	Post: PO BOX 437 West Perth WA						



Appendix 1 - Resource Estimates

Wa Project		Indicated			Inferred			Total	
	Tonnes	Au	Au	Tonnes	Au	Au	Tonnes	Au	Au
	t	g/t	Ounces	t	g/t	Ounces	t	g/t	Ounces
Julie West	383,000	4.2	52,100	32,000	4	4,100	415,000	4.2	56,200
Kandia 4000 Zone	1,973,000	1	62,900	1,150,000	0.8	31,200	3,123,000	0.9	94,100
Kandia 8000 Zone				229,000	1.8	13,400	229,000	1.8	13,400
Total	2,356,000		115,000	1,411,000	1.1	48,700	3,767,000	1.4	163,700

Note: A 0.5g/t Au cut-off has been used for the 4000 Zone, and a 1.0g/t Au cut-off has been used for the 8000 Zone

Akoko Project		Indicated			Inferred			Total	
	Tonnes	Au	Au	Tonnes	Au	Au	Tonnes	Au	Au
	t	g/t	Ounces	t	g/t	Ounces	t	g/t	Ounces
Akoko South				610,300	1.3	25,900	610,300	1.3	25,900
Akoko North	525,000	1.6	27,007	578,000	2.7	50,174	1,103,000	2.2	77,400
Total	525,000	1.6	27,007	1,188,300	2	76,074	1,713,300	1.9	103,300

Total		Indicated			Inferred			Total	
	Tonnes	Au	Au	Tonnes	Au	Au	Tonnes	Au	Au
	t	g/t	Ounces	t	g/t	Ounces	t	g/t	Ounces
Wa Project	2,356,000	1.5	115,000	1,411,000	1.1	48,700	3,767,000	1.4	163,700
Akoko Project	525,000	1.6	27,007	1,188,300	2	76,074	1,713,300	1.9	103,300
Total	2,881,000	1.5	142,007	2,599,300	1.5	124,774	5,480,300	1.5	267,000

Information in this announcement that relates to Exploration Results is based on information compiled by Haydn Hadlow, Castle Minerals Limited Exploration Manager, who is a Member of The Australasian Institute of Mining and Metallurgy. Haydn Hadlow is a permanent employee of Castle Minerals Limited and has sufficient experience that is relevant to the style of mineralisation and type of deposit under consideration and to the activity which he is undertaking to qualify as a Competent Person as defined in the 2004 JORC Code. Haydn Hadlow consents to the inclusion in the report of the matters based on the information in the form and context in which it appears.

Information in this announcement that relates to the Mineral Resources is based on information compiled by Michael Ivey, Castle Minerals Limited Managing Director, who is a Member of The Australasian Institute of Mining and Metallurgy. Michael Ivey is a permanent employee of Castle Minerals Limited and has sufficient experience that is relevant to the style of mineralisation and type of deposit under consideration and to the activity which he is undertaking to qualify as a Competent Person as defined in the 2004 JORC Code. Michael Ivey consents to the inclusion in the announcement of the matters based on the information in the form and context in which it appears.